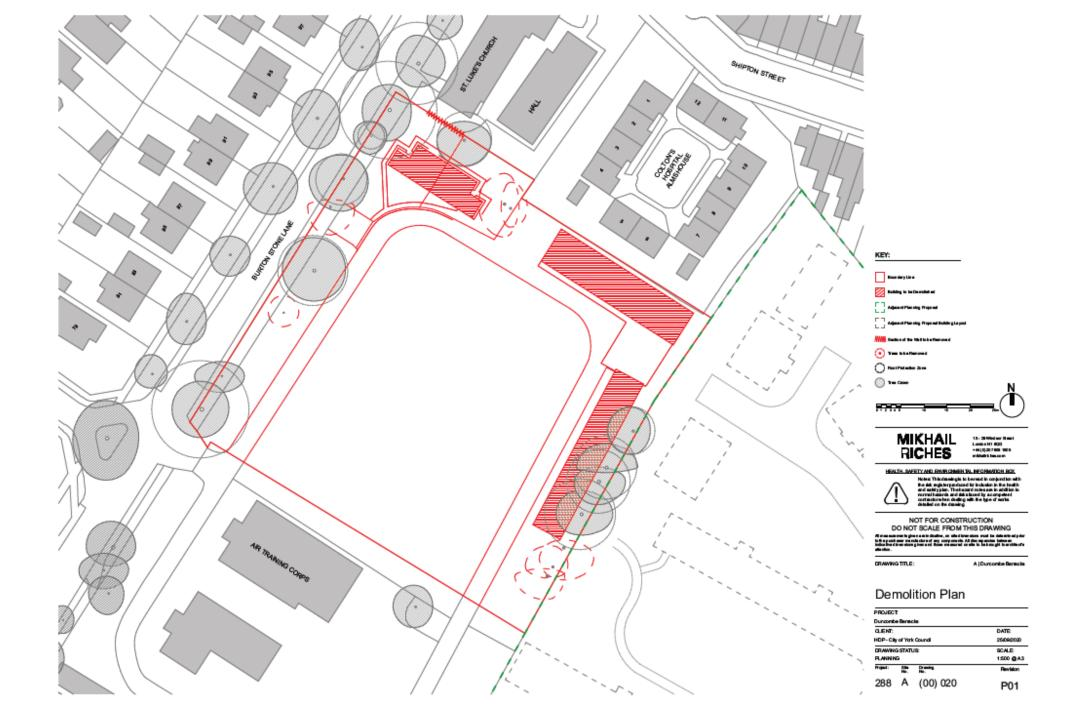


Area Planning Sub-Committee

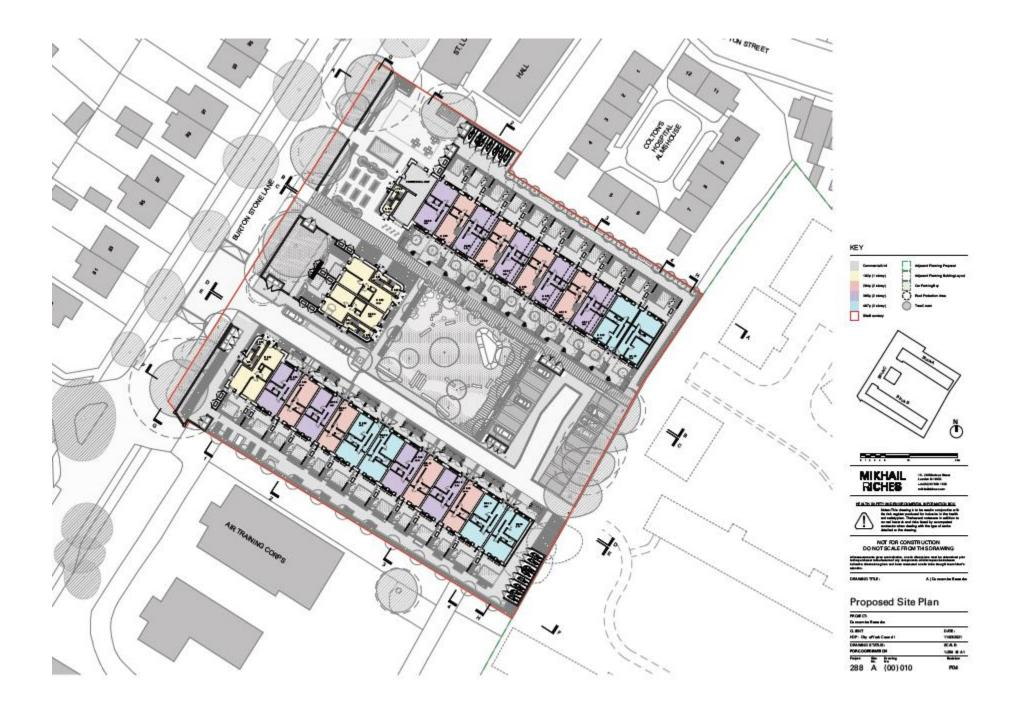
20/01902/FULM

Duncombe Barracks, Burton Stone Lane

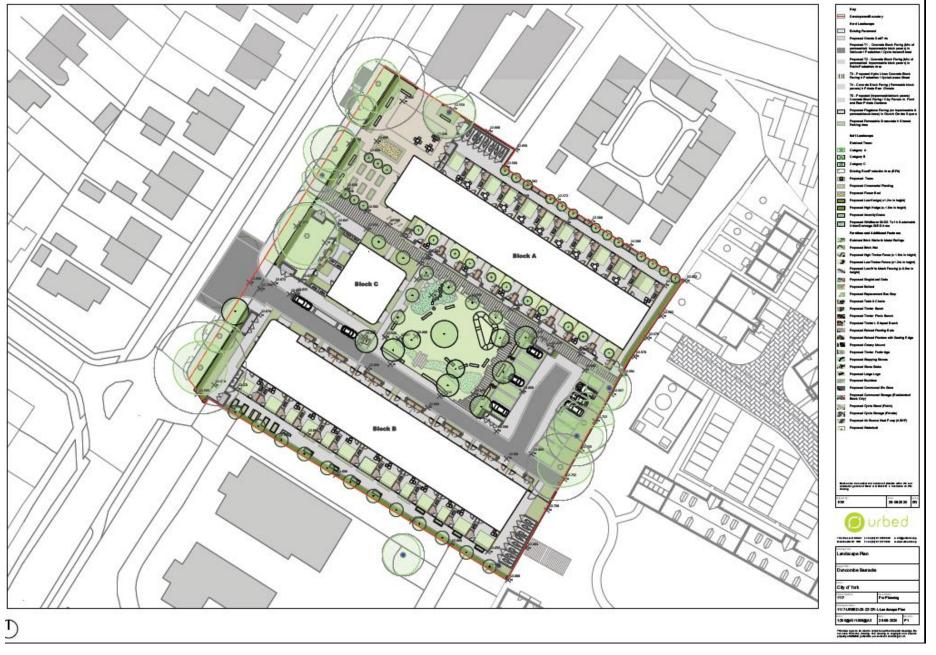
Existing site and demolition plan



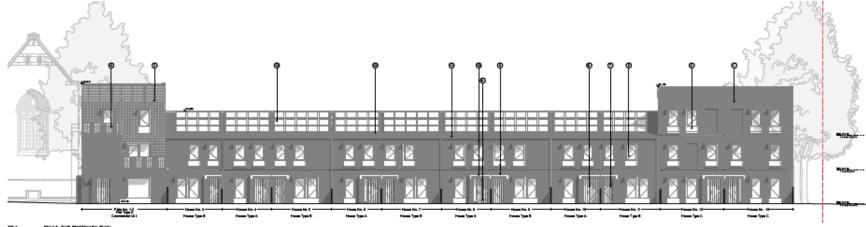
Site plan

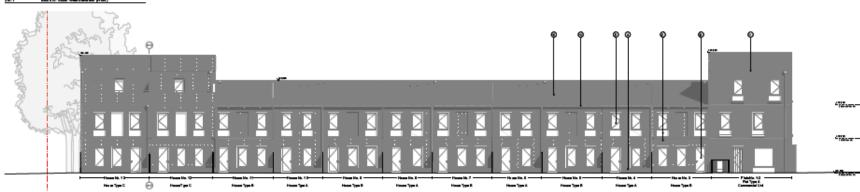


Landscape proposals



Block A Elevations





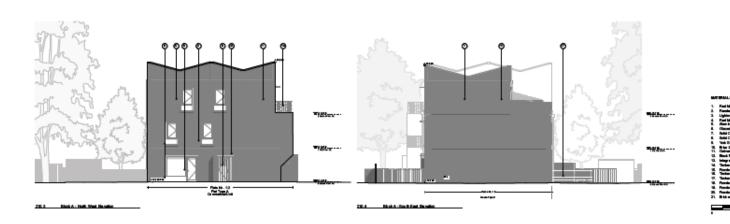


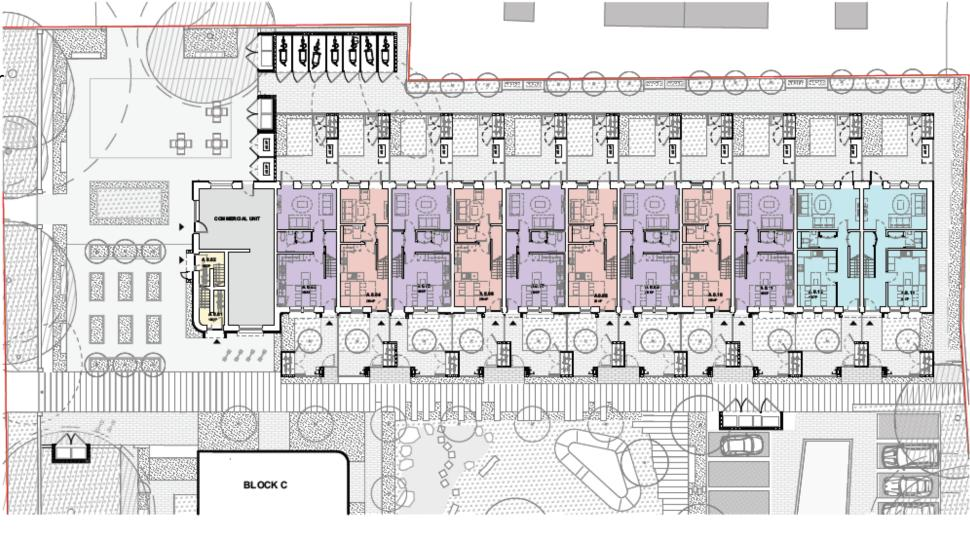


FIGURE 18 CONTROL OF THE STATE OF THE STATE

Block A, Elevation

Dunismin Banasia					
CLUEN		DATE			
HDP: City of York Constrain			20 HEADING		
CRAWING STATUS PLANNING			SOTE		
				Paper	-
288	Α	(00) 210	P01		

Block A ground floor layout





MIKHAIL RICHES

TO -25 felled our Street Lands of HT 800 +44 (000 mins mins mit halfath on one or

Block A, Ground Floor Plan

A | Durcombe Baracia

HOLA, SOFETY AND EMPROPHENT NA RECORDATION SIZE

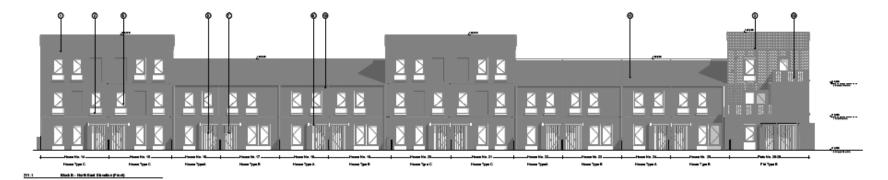
When This Creating bits hereral in completion ash
Hotel This Creating bits hereral in completion ash
Hotel This Creating bits hereral in control for health
hotel and party. The house cheekees in another in
correct in and soft here house control in a completed
correct in another of the financial
and in the type of funds

NOT ECON CONNITRUITION

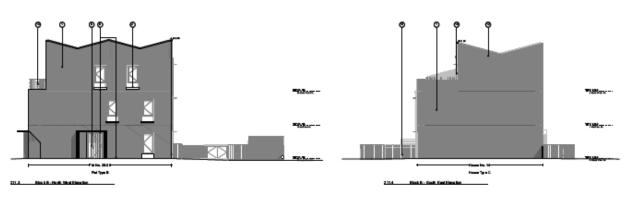
NOT FOR CONSTRUCTION
DO NOT SCALE FROM THIS DRAWING
At an aurement give an industry, a sith denomine scale obtained prior
to be protein when the dirty in your mit. At design of the latest

PROJECT				
Duncomb	e Barrac	ia		
CLENT:			DATE:	
HDP-City of York Coundi			25092030	
DRAWING STATUS: PLANNING			90A.E 1200 @A3	
288	Α	(00) 100	P01	

Block B elevations

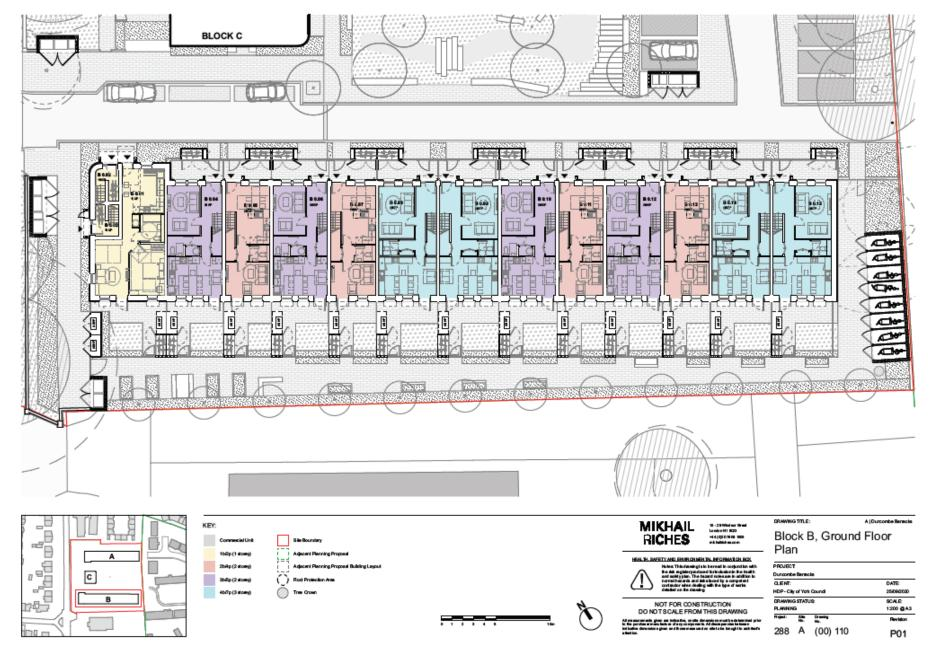




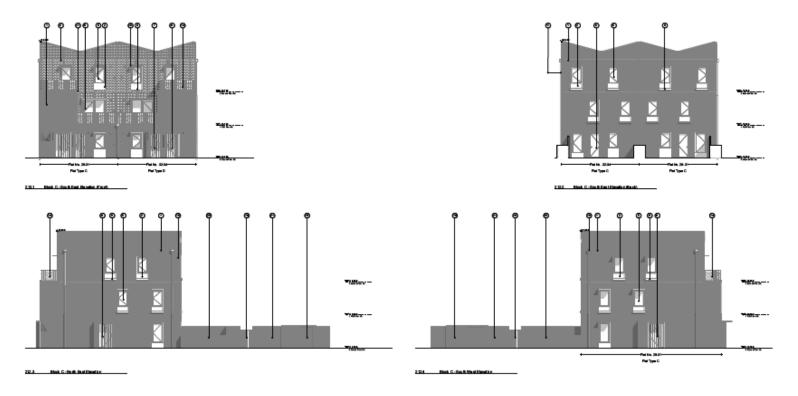




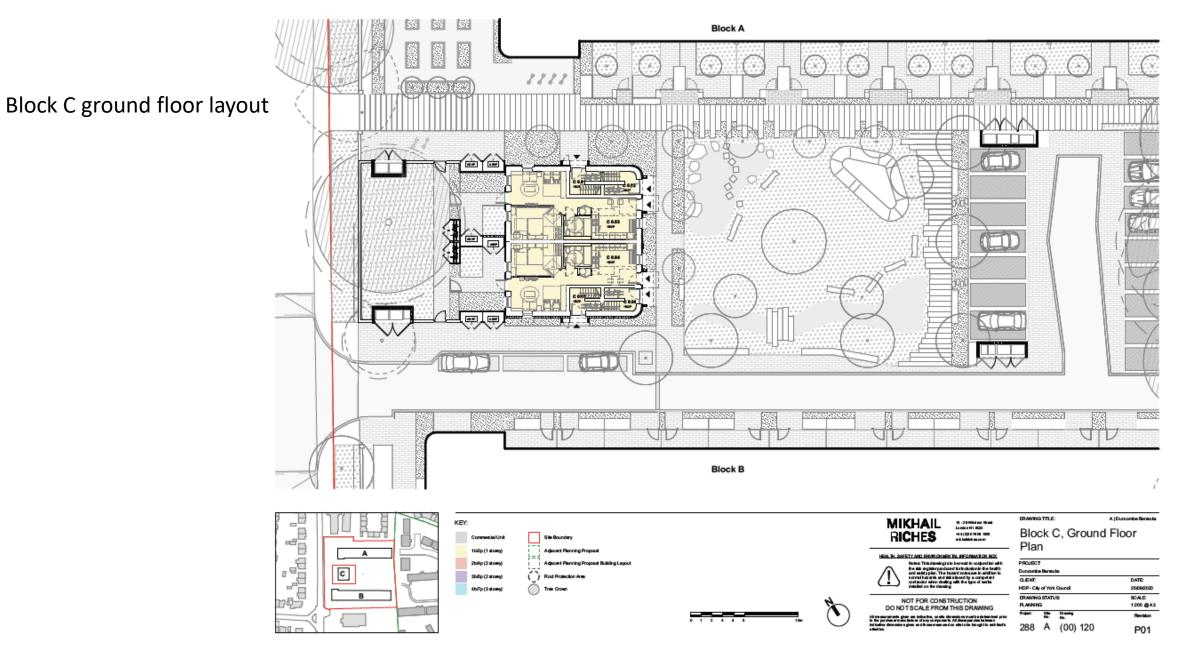
Block B ground floor layout



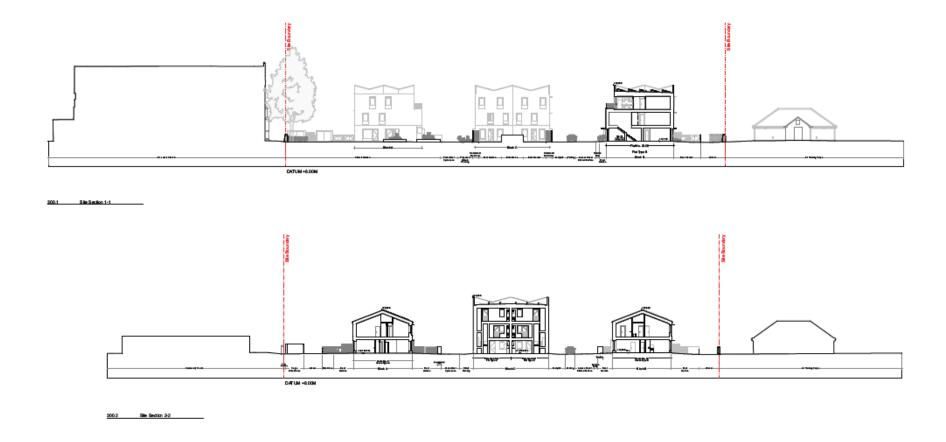
Block C elevations





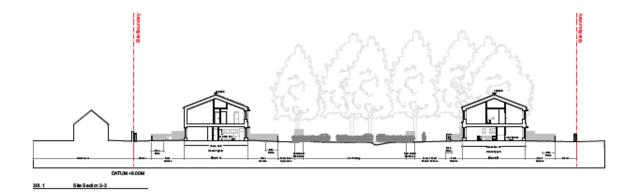


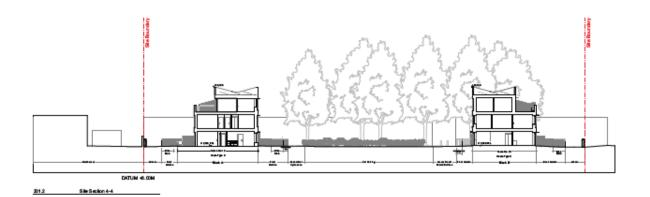
Site sections 1 and 2






Site sections 3 and 4





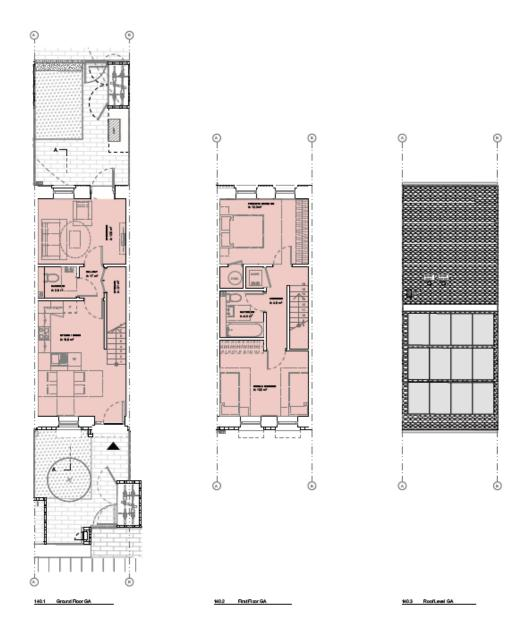


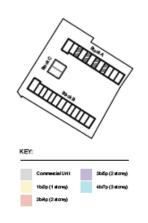




Site Section 3&4

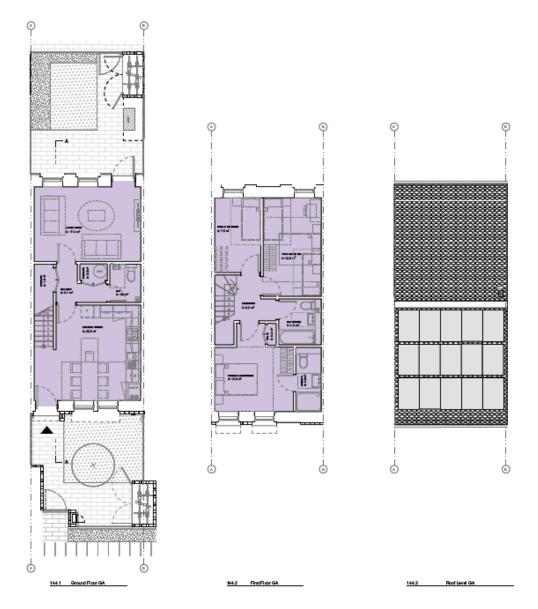
House type A Block A

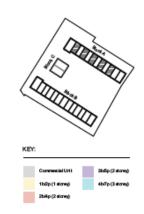







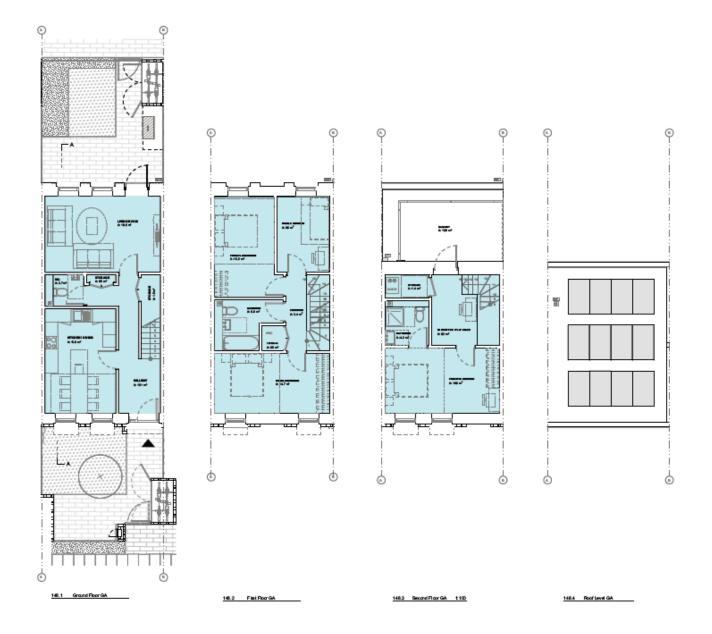
House Type B Block A plans

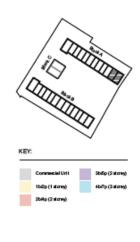






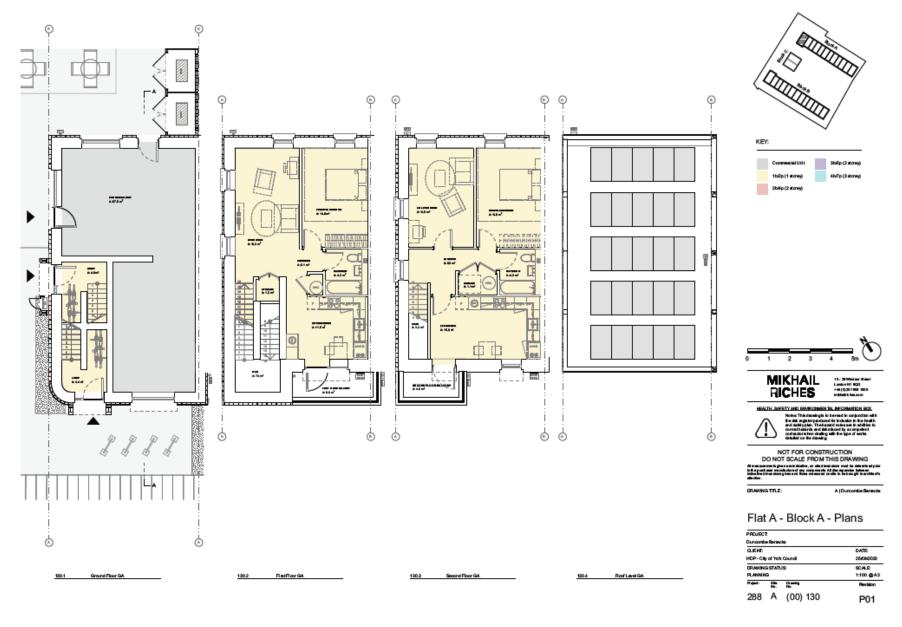
House Type C Block A plans



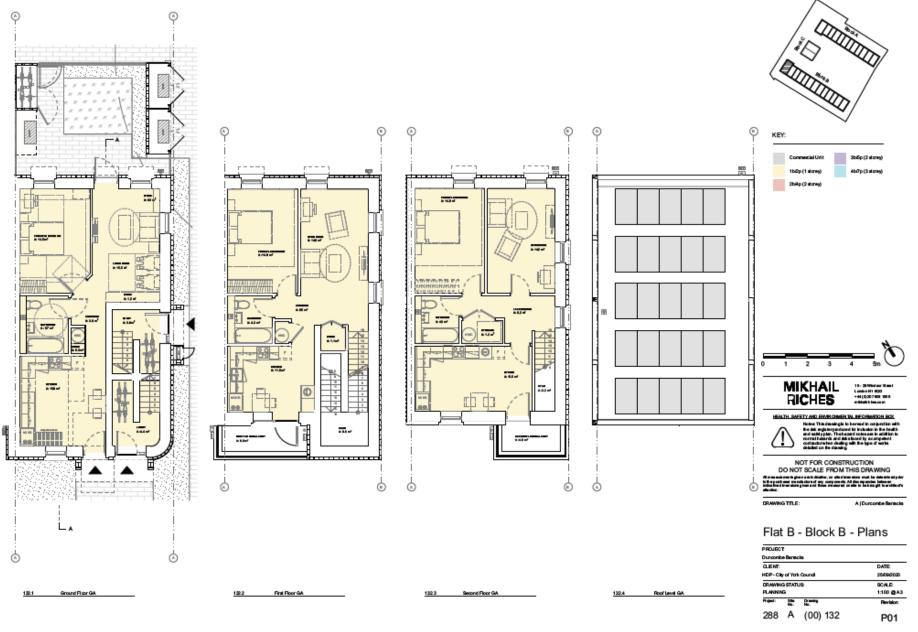




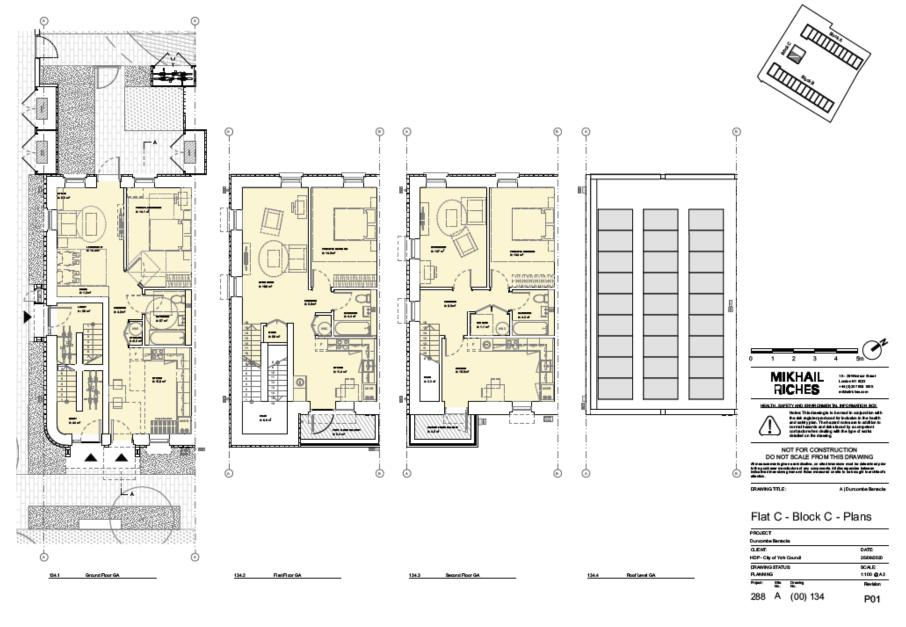
Flat A Block A plans



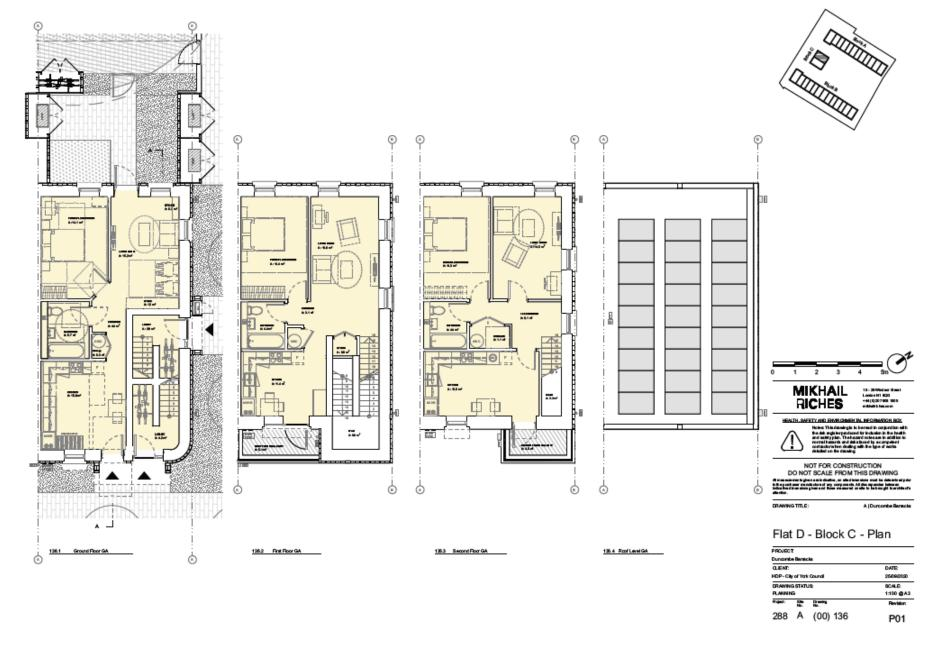
Flat B Block B plans



Flat C Block C



Flat D Block C



Google aerial photo 81 Burton Stone ane, York, YO30 6BZ Site – looking north east along Burton Stone Lane



Looking south west along Burton Stone Lane

